#### National Register of Historic Places Continuation Sheet

Washington Grove Historic District (M:21-5)
Additional Documentation and Boundary Increase
Name of Property

Montgomery C	County, Maryland
County	and State

Section PHOTOS Page 1

#### **Index to Photographs**

The photographs included in the nomination are organized starting with a select number of images that depict the primary views that contribute to the resource and represent important spatial elements of the Washington Grove Historic District. Following these is a series of photographs of some of the historic associated features that contribute to the district's setting. Finally, there are a select number of photographs of contributing buildings (arranged in roughly chronological order) and representative streetscapes.

The following information applies to all photographs that accompany this documentation:

Maryland Inventory of Historic Properties (MIHP) Number: M: 21-5

Name of Property: Washington Grove Historic District

Location: Montgomery County, Maryland Photographer: Robinson & Associates, Inc.

Date taken: 2018

Location of original digital files: MD SHPO

### **National Register of Historic Places Continuation Sheet**

Washington Grove Historic District (M:21-5)
Additional Documentation and Boundary Increase
Name of Property

Montgomery County, Maryland

County and State



MD\_ MontgomeryCounty\_WashingtonGroveHD\_0001.tif View looking south down Grove Avenue

### **National Register of Historic Places Continuation Sheet**

Washington Grove Historic District (M:21-5)
Additional Documentation and Boundary Increase
Name of Property

Montgomery County, Maryland

County and State



MD\_ MontgomeryCounty\_WashingtonGroveHD\_0002.tif Oak Street looking southeast through Woodward Park

### **National Register of Historic Places Continuation Sheet**

Washington Grove Historic District (M:21-5)
Additional Documentation and Boundary Increase
Name of Property

Montgomery County, Maryland

County and State



MD\_ MontgomeryCounty\_WashingtonGroveHD\_0003.tif First Avenue looking northeast toward the Circle

### **National Register of Historic Places Continuation Sheet**

Washington Grove Historic District (M:21-5)
Additional Documentation and Boundary Increase
Name of Property

Montgomery County, Maryland

County and State




MD\_ MontgomeryCounty\_WashingtonGroveHD\_0004.tif View looking south across the Circle

### **National Register of Historic Places Continuation Sheet**

Washington Grove Historic District (M:21-5)
Additional Documentation and Boundary Increase
Name of Property

Montgomery County, Maryland

County and State



MD\_ MontgomeryCounty\_WashingtonGroveHD\_0005.tif
View of the Humpback Bridge looking northwest from the Washington Grove station

# **National Register of Historic Places Continuation Sheet**

Washington Grove Historic District (M:21-5)
Additional Documentation and Boundary Increase
Name of Property

Montgomery County, Maryland

County and State



MD\_ MontgomeryCounty\_WashingtonGroveHD\_0006.tif View of 17030 Oakmont Avenue (Hershey's Restaurant) looking southeast from the Washington Grove station

### **National Register of Historic Places Continuation Sheet**

Washington Grove Historic District (M:21-5)
Additional Documentation and Boundary Increase
Name of Property

Montgomery County, Maryland

County and State



MD\_ MontgomeryCounty\_WashingtonGroveHD\_0007.tif View from the Humpback Bridge looking southeast into Washington Grove

# **National Register of Historic Places Continuation Sheet**

Washington Grove Historic District (M:21-5)
Additional Documentation and Boundary Increase
Name of Property

Montgomery County, Maryland

County and State



MD\_ MontgomeryCounty\_WashingtonGroveHD\_0008.tif
View from the Humpback Bridge looking northwest toward the silos at 671-681 East Diamond Street

### **National Register of Historic Places Continuation Sheet**

Washington Grove Historic District (M:21-5)
Additional Documentation and Boundary Increase
Name of Property

Montgomery County, Maryland

County and State



MD\_ MontgomeryCounty\_WashingtonGroveHD\_0009.tif Washington Grove Lane looking southwest

# **National Register of Historic Places Continuation Sheet**

Washington Grove Historic District (M:21-5)
Additional Documentation and Boundary Increase
Name of Property

Montgomery County, Maryland	Montg	omerv	County.	Marv	land
-----------------------------	-------	-------	---------	------	------

County and State



MD\_ MontgomeryCounty\_WashingtonGroveHD\_0010.tif

View looking west from the south end of Hickory Road of the silos and former feed mill at 671-681 East

Diamond Street

## **National Register of Historic Places Continuation Sheet**

Washington Grove Historic District (M:21-5)
Additional Documentation and Boundary Increase
Name of Property

Montgomery County, Maryland

County and State



MD\_ MontgomeryCounty\_WashingtonGroveHD\_0011.tif
Looking south across the Washington Grove Meadow Conservation Park

#### **National Register of Historic Places Continuation Sheet**

Washington Grove Historic District (M:21-5)
Additional Documentation and Boundary Increase
Name of Property

Montgomery County, Maryland

County and State



MD\_ MontgomeryCounty\_WashingtonGroveHD\_0012.tif View from the eastern edge of the Washington Grove Meadow Conservation Park looking west toward the cottages in Washington Grove

### **National Register of Historic Places Continuation Sheet**

Washington Grove Historic District (M:21-5)
Additional Documentation and Boundary Increase
Name of Property

Montgomery County, Maryland

County and State



MD\_MontgomeryCounty\_WashingtonGroveHD\_0013.tif The Circle, looking south

### **National Register of Historic Places Continuation Sheet**

Washington Grove Historic District (M:21-5)
Additional Documentation and Boundary Increase
Name of Property

Montgomery County, Maryland

County and State



MD\_ MontgomeryCounty\_WashingtonGroveHD\_0014.tif Wade Park, looking northeast

### **National Register of Historic Places Continuation Sheet**

Washington Grove Historic District (M:21-5)
Additional Documentation and Boundary Increase
Name of Property

Montgomery County, Maryland

County and State



MD\_ MontgomeryCounty\_WashingtonGroveHD\_0015.tif Maple Avenue, looking north

## **National Register of Historic Places Continuation Sheet**

Washington Grove Historic District (M:21-5)
Additional Documentation and Boundary Increase
Name of Property

Montgomery County, Maryland

County and State



MD\_ MontgomeryCounty\_WashingtonGroveHD\_0016.tif
Morgan Park and the Grove Road entrance to Washington Grove

### **National Register of Historic Places Continuation Sheet**

Washington Grove Historic District (M:21-5)
Additional Documentation and Boundary Increase
Name of Property

Montgomery County, Maryland

County and State



MD\_ MontgomeryCounty\_WashingtonGroveHD\_0017.tif Center Street, looking west

### **National Register of Historic Places Continuation Sheet**

Washington Grove Historic District (M:21-5)
Additional Documentation and Boundary Increase
Name of Property

Montgomery County, Maryland

County and State



MD\_ MontgomeryCounty\_WashingtonGroveHD\_0018.tif Chapel Park, looking south

### **National Register of Historic Places Continuation Sheet**

Washington Grove Historic District (M:21-5)
Additional Documentation and Boundary Increase
Name of Property

Montgomery County, Maryland

County and State



MD\_ MontgomeryCounty\_WashingtonGroveHD\_0019.tif Woodward Park

### **National Register of Historic Places Continuation Sheet**

Washington Grove Historic District (M:21-5)
Additional Documentation and Boundary Increase
Name of Property

Montgomery County, Maryland

County and State



MD\_MontgomeryCounty\_WashingtonGroveHD\_0020.tif East Woods

### **National Register of Historic Places Continuation Sheet**

Washington Grove Historic District (M:21-5)
Additional Documentation and Boundary Increase
Name of Property

County and State



MD\_ MontgomeryCounty\_WashingtonGroveHD\_0021.tif West Woods

### **National Register of Historic Places Continuation Sheet**

Washington Grove Historic District (M:21-5)
Additional Documentation and Boundary Increase
Name of Property

Montgomery	County,	Mary	land
------------	---------	------	------

County and State



MD\_ MontgomeryCounty\_WashingtonGroveHD\_0022.tif Street sign, corner of Brown Street and Grove Avenue

### **National Register of Historic Places Continuation Sheet**

Washington Grove Historic District (M:21-5)
Additional Documentation and Boundary Increase
Name of Property

Montgomery County, Maryland

County and State



MD\_ MontgomeryCounty\_WashingtonGroveHD\_0023.tif 15 the Circle, looking east

### **National Register of Historic Places Continuation Sheet**

Washington Grove Historic District (M:21-5)
Additional Documentation and Boundary Increase
Name of Property

Montgomery County, Maryland

County and State



MD\_ MontgomeryCounty\_WashingtonGroveHD\_0024.tif 1 the Circle, looking south

### **National Register of Historic Places Continuation Sheet**

Washington Grove Historic District (M:21-5)
Additional Documentation and Boundary Increase
Name of Property

Montgomery County, Maryland

County and State



MD\_ MontgomeryCounty\_WashingtonGroveHD\_0025.tif 313 Grove Avenue, looking northeast

### **National Register of Historic Places Continuation Sheet**

Washington Grove Historic District (M:21-5)
Additional Documentation and Boundary Increase
Name of Property

Montgomery County, Maryland

County and State



MD\_ MontgomeryCounty\_WashingtonGroveHD\_0026.tif 416 Fifth Avenue, looking northwest

### **National Register of Historic Places Continuation Sheet**

Washington Grove Historic District (M:21-5)
Additional Documentation and Boundary Increase
Name of Property

Montgomery County, Maryland

County and State



MD\_ MontgomeryCounty\_WashingtonGroveHD\_0027.tif 112 Grove Avenue, looking northwest

### **National Register of Historic Places Continuation Sheet**

Washington Grove Historic District (M:21-5)
Additional Documentation and Boundary Increase
Name of Property

Montgomery County, Maryland

County and State



MD\_ MontgomeryCounty\_WashingtonGroveHD\_0028.tif 119 Maple Avenue, looking southeast

### **National Register of Historic Places Continuation Sheet**

Washington Grove Historic District (M:21-5)
Additional Documentation and Boundary Increase
Name of Property

Montgomery County, Maryland

County and State



MD\_ MontgomeryCounty\_WashingtonGroveHD\_0029.tif 300 Grove Avenue (McCathran Hall), looking northwest

### **National Register of Historic Places Continuation Sheet**

Washington Grove Historic District (M:21-5)
Additional Documentation and Boundary Increase
Name of Property

Montgomery County, Maryland

County and State



MD\_ MontgomeryCounty\_WashingtonGroveHD\_0030.tif 409 Fifth Avenue, looking southeast

### **National Register of Historic Places Continuation Sheet**

Washington Grove Historic District (M:21-5)
Additional Documentation and Boundary Increase
Name of Property

Montgomery County, Maryland

County and State



MD\_ MontgomeryCounty\_WashingtonGroveHD\_0031.tif 109 Maple Avenue, looking southeast

### **National Register of Historic Places Continuation Sheet**

Washington Grove Historic District (M:21-5)
Additional Documentation and Boundary Increase
Name of Property

Montgomery County, Maryland

County and State



MD\_ MontgomeryCounty\_WashingtonGroveHD\_0032.tif 108 Grove Avenue, looking northeast

### **National Register of Historic Places Continuation Sheet**

Washington Grove Historic District (M:21-5)
Additional Documentation and Boundary Increase
Name of Property

Montgomery County, Maryland

County and State



MD\_ MontgomeryCounty\_WashingtonGroveHD\_0033.tif 103 Brown Street, looking northeast

### **National Register of Historic Places Continuation Sheet**

Washington Grove Historic District (M:21-5)
Additional Documentation and Boundary Increase
Name of Property

Montgomery County, Maryland

County and State



MD\_ MontgomeryCounty\_WashingtonGroveHD\_0034.tif 105 Washington Grove Lane (Odd Fellows Hall), looking east

### **National Register of Historic Places Continuation Sheet**

Washington Grove Historic District (M:21-5)
Additional Documentation and Boundary Increase
Name of Property

Montgomery County, Maryland

County and State



MD\_ MontgomeryCounty\_WashingtonGroveHD\_0035.tif 410 Oak Street, looking south

## **National Register of Historic Places Continuation Sheet**

Washington Grove Historic District (M:21-5)
Additional Documentation and Boundary Increase
Name of Property

Montgomery County, Maryland

County and State



MD\_ MontgomeryCounty\_WashingtonGroveHD\_0036.tif 201 Washington Grove Lane, looking southeast

## **National Register of Historic Places Continuation Sheet**

Washington Grove Historic District (M:21-5)
Additional Documentation and Boundary Increase
Name of Property

Montgomery County, Maryland

County and State



MD\_ MontgomeryCounty\_WashingtonGroveHD\_0037.tif 402 Fourth Avenue, looking east

## **National Register of Historic Places Continuation Sheet**

Washington Grove Historic District (M:21-5)
Additional Documentation and Boundary Increase
Name of Property

Montgomery County, Maryland

County and State



MD\_ MontgomeryCounty\_WashingtonGroveHD\_0038.tif 316 Grove Avenue (Women's Clubhouse), looking northwest

## **National Register of Historic Places Continuation Sheet**

Washington Grove Historic District (M:21-5)
Additional Documentation and Boundary Increase
Name of Property

Montgomery County, Maryland

County and State



MD\_ MontgomeryCounty\_WashingtonGroveHD\_0039.tif 106 Pine Avenue, looking northwest

## **National Register of Historic Places Continuation Sheet**

Washington Grove Historic District (M:21-5)
Additional Documentation and Boundary Increase
Name of Property

Montgomery County, Maryland

County and State



MD\_ MontgomeryCounty\_WashingtonGroveHD\_0040.tif 13 Center Street, looking north

## **National Register of Historic Places Continuation Sheet**

Washington Grove Historic District (M:21-5)
Additional Documentation and Boundary Increase
Name of Property

Montgomery County, Maryland

County and State



MD\_MontgomeryCounty\_WashingtonGroveHD\_0041.tif 205 Grove Avenue, looking southeast

## **National Register of Historic Places Continuation Sheet**

Washington Grove Historic District (M:21-5)
Additional Documentation and Boundary Increase
Name of Property

Montgomery County, Maryland

County and State



MD\_ MontgomeryCounty\_WashingtonGroveHD\_0042.tif 415 Chestnut Street, looking southeast

### **National Register of Historic Places Continuation Sheet**

Washington Grove Historic District (M:21-5)
Additional Documentation and Boundary Increase
Name of Property

Montgomery County, Maryland

County and State



MD\_ MontgomeryCounty\_WashingtonGroveHD\_0043.tif 313 Chestnut Avenue (Washington Grove United Methodist Church), looking west

## **National Register of Historic Places Continuation Sheet**

Washington Grove Historic District (M:21-5)
Additional Documentation and Boundary Increase
Name of Property

Montgomery County, Maryland

County and State



MD\_ MontgomeryCounty\_WashingtonGroveHD\_0044.tif
First Avenue streetscape, looking northeast from Center Street

## **National Register of Historic Places Continuation Sheet**

Washington Grove Historic District (M:21-5)
Additional Documentation and Boundary Increase
Name of Property

Montgomery County, Maryland

County and State



MD\_ MontgomeryCounty\_WashingtonGroveHD\_0045.tif Grove Avenue streetscape, looking southeast

### NATIONAL REGISTER OF HISTORIC PLACES INVENTORY -- NOMINATION FORM

M-21-5	
FOR NPS USE ONLY	
RECEIVED	
DATE ENTERED	 

<b>U</b>	NSTRUCTIONS IN HOW	<i>N TO COMPLETE NATIONAL</i> COMPLETE APPLICABLE S	REGISTER FORMS SECTIONS	·
NAME	THE ALL LIVING			
HISTORIC				
AND/OR COMMON				
	Town of Washington	n Grove		
LOCATION	J ·			
STREET & NUMBER	•			
		-	_NOT FOR PUBLICATION	
CITY, TOWN		v Caithanshung	CONGRESSIONAL DISTR	ICT
	shington Grove	_X VICINITY OF Gaithersburg	COUNTY	CODE
STATE Mai	ryland	24	Montgomery	031
CLASSIFIC				
CLASSIFIC	211014			
CATEGORY	OWNERSHIP	STATUS	PRES	ENT USE
X DISTRICT	PUBLIC	XOCCUPIED	AGRICULTURE	MUSEUM *
BUILDING(S)	PRIVATE	UNOCCUPIED	COMMERCIAL	X_PARK
STRUCTURE	<b>Х</b> _вотн	WORK IN PROGRESS	EDUCATIONAL	X_PRIVATE RESIDENC
SITE	PUBLIC ACQUISITI	ON ACCESTIBLE	ENTERTAINMENT	X_RELIGIOUS
OBJECT	_IN PROCESS	XYES: RESTRICTED	GOVERNMENT	SCIENTIFIC
	BEING CONSIDERED	YES: UNRESTRICTED	INDUSTRIAL	TRANSPORTATION
	TELING CONSIDERED	TES. UNINESTRICTED	INDOSTRIAL	
OWNER O		NO	MILITARY	X_OTHER. Forest
	F PROPERTY		MILITARY	
NAME See at	F PROPERTY	NO	MILITARY	
STREET & NUMBER	F PROPERTY tached list of name	NO es and address of owners VICINITY OF	MILITARY  of record.	
STREET & NUMBER	F PROPERTY	NO es and address of owners VICINITY OF	MILITARY  of record.	
See at STREET & NUMBER	F PROPERTY tached list of name		MILITARY  of record.	
See at STREET & NUMBER CITY. TOWN	F PROPERTY tached list of name	NO es and address of owners VICINITY OF	MILITARY  of record.	
See at STREET & NUMBER CITY. TOWN	F PROPERTY  tached list of name  N OF LEGAL DES	vicinity of SCRIPTION of Montgomery County	MILITARY  of record.	
See at STREET & NUMBER  CITY. TOWN  LOCATION  COURTHOUSE. REGISTRY OF DEEDS	F PROPERTY  tached list of name  N OF LEGAL DES		MILITARY  of record.  STATE	X_OTHER Forest
See at STREET & NUMBER  CITY. TOWN  LOCATION  COURTHOUSE. REGISTRY OF DEEDS  STREET & NUMBER	F PROPERTY  tached list of name  N OF LEGAL DES	vicinity of SCRIPTION of Montgomery County	MILITARY  of record.  STATE	
See at STREET & NUMBER  CITY. TOWN  LOCATION  COURTHOUSE. REGISTRY OF DEEDS  STREET & NUMBER  CITY. TOWN	F PROPERTY  tached list of name  N OF LEGAL DES  Land Records of Montgomery Cou	VICINITY OF SCRIPTION of Montgomery County unty Courthouse	MILITARY  of record.  STATE	X_OTHER Forest
See at STREET & NUMBER CITY. TOWN  LOCATION COURTHOUSE. REGISTRY OF DEEDS STREET & NUMBER CITY. TOWN  REPRESEN	F PROPERTY  tached list of name  N OF LEGAL DES  Land Records of Montgomery Cou	vicinity of SCRIPTION of Montgomery County	MILITARY  of record.  STATE	X_OTHER Forest
See at STREET & NUMBER  CITY. TOWN  LOCATION  COURTHOUSE. REGISTRY OF DEEDS STREET & NUMBER  CITY. TOWN	F PROPERTY  tached list of name  N OF LEGAL DES  Land Records of Montgomery Cou	VICINITY OF SCRIPTION of Montgomery County unty Courthouse	MILITARY  of record.  STATE	X_OTHER Forest
See at STREET & NUMBER  CITY. TOWN  LOCATION  COURTHOUSE. REGISTRY OF DEEDS  STREET & NUMBER  CITY. TOWN  REPRESEN	F PROPERTY  tached list of name  N OF LEGAL DES  Land Records of Montgomery Cou	VICINITY OF SCRIPTION of Montgomery County unty Courthouse	MILITARY  of record.  STATE	X_OTHER Forest
See at STREET & NUMBER  CITY. TOWN  LOCATION  COURTHOUSE. REGISTRY OF DEEDS  STREET & NUMBER  CITY. TOWN  REPRESENTILE	F PROPERTY  tached list of name  N OF LEGAL DES  Land Records of Montgomery Cou		MILITARY  of record.  STATE	X_OTHER Forest
See at STREET & NUMBER  CITY. TOWN  LOCATION  COURTHOUSE. REGISTRY OF DEEDS  STREET & NUMBER  CITY. TOWN  REPRESENTIFLE  DATE  DEPOSITORY FOR	F PROPERTY  tached list of name  N OF LEGAL DES  Land Records of Montgomery Cou		of record.  STATE  STATE  Maryland	X_OTHER Forest
See at STREET & NUMBER CITY. TOWN  LOCATION COURTHOUSE. REGISTRY OF DEEDS STREET & NUMBER CITY. TOWN  REPRESENTILE DATE	F PROPERTY  tached list of name  N OF LEGAL DES  Land Records of Montgomery Cou		of record.  STATE  STATE  Maryland	X_OTHER Forest

X\_EXCELLENT

\_\_GOOD

\_\_FAIR

CONDITION

CHECK ONE

**CHECK ONE** 

Mid1-5

\_\_DETERIORATED

\_\_UNEXPOSED

\_\_RUINS

X\_UNALTERED X\_ALTERED X\_ORIGINAL SITE

\_\_MOVED DATE\_\_\_\_

DESCRIBE THE PRESENT AND ORIGINAL (IF KNOWN) PHYSICAL APPEARANCE

Washington Grove is an incorporated town in central Montgomery County contained within its own forest preserve, probably the only community in Maryland which has dedicated more of its lands to wilderness preservation than to urban development.

Founded over a century ago as a religious camp meeting ground, Washington Grove evolved into a summer retreat from the heat of Washington, D. C. and became a cultural stop on the Chautauqua Circuit. In its present incarnation it is a community of individualistic, largely Gothic Revival cottages, whose year-round residents are intent on guarding against encroachment from commercial, industrial, or residential developers.

Located on the Baltimore and Ohio Railroad between Gaithersburg and Rockville, this historic district occupies 200 acres or about 0.3 square miles. It is covered by a contemporary master plan, adopted by the Town of Washington Grove in 1975, conforming generally to a plan drawn up by its founding fathers in 1873. The master plan states this strong sense of purpose:

The great majority of citizens in this enclave are intent upon the preservation of the integrity of the Grove and thus a way of life to which the first citizens gave direction.

The Town is bounded by the City of Gaithersburg to the north, the railroad to the west, housing developments to the east, and expanding industrialization and prospective housing to the south. It lies within a mile of the proposed Shady Grove Metro Station, the northern terminus of the Washington subway system, and thus will be under even heavier developmental pressures during the 1980s and beyond.

Washington Grove today consists of 175 single-family dwellings, no apartment houses and a population of about 700. There is no industry located or permitted within the Town The only commercial activity is confined to a small shopping center of four stores at the northwest corner. The Town is served by its own second class post office located across the B & O Railroad tracks in Hershey's Restaurant building. Housing occupies about 85 acres, parks within the Town cover 23 acres, and the forest reserves around the Town comprise the remaining 92 acres. The division in Town land use is 57.5 per cent undeveloped forest and parkland and 42.5 per cent urban development. The largest of the four parks within the Town extends nearly the length of the residential community. It contains tennis, basketball, baseball, picnic, and playground facilities and a gazebo which serves as a bandstand for concerts.

The woodlands are divided into two tracts: the East Woods of 45 acres and the Lake Woods to the north and west of 47 acres. Within the Lake Woods is a man-made spring-fed lake, known as Maple Lake, which is used as the Town's swimming facility. There are walking trails in both woods and firebreaks in the East Woods. Otherwise, the Town's forests have been left in their natural state for over thirty years, and they will be preserved permanently in this fashion, according to a forest policy adopted by the Town in 1972 when the issue of harvesting timber was raised and rejected. In adopting its forest preservation policy, the Town cited the description of Washington Grove by a former mayor and poet laureate, Irving L. McCathran:

SEE CONTINUATION SHEET #1.

Form No 10-300a (Hev. 10-74)

> UNITED STATES DEPARTMENT OF THE INTERIOR **NATIONAL PARK SERVICE**

#### NATIONAL REGISTER OF HISTORIC PLACES **INVENTORY -- NOMINATION FORM**

OR NPS	USE ONLY			
HECEIVE	) · v		·	
	7.1			
ATE EN	ERED F	- T		

Washington Grove Montgomery County

CONTINUATION SHEET Maryland . ITEM NUMBER

PAGE

(DESCRIPTION, continued)

It is a town within a forest, an oasis of tranquility and a rustic jewel in the diadem of the great Free State of Maryland.

It was this forest that attracted Washington Grove's early settlers, led by a group of Methodist clergy from Washington who were seeking a camp meeting ground for summer preaching missions. In 1873, the year the B & O opened its Metropolitan Branch Line which passes this area, the Methodists purchased 268 acres from Nathan and Elizabeth Cook, chosen for its beautiful groves, springs, elevation, and good drainage. Forming the Washington Grove Camp Meeting Association, chartered by the Maryland Legislature on March 30, 1874 and approved by Governor James B. Groome, they sold 1,000 shares at \$20 per share to eligible Methodists. One share entitled the owner to a tent site and five shares to a cottage site. Cottage sites, 50 x 150 feet, became the standard building lot for most of today's Washington Grove houses.

The camp ground was laid out with six avenues radiating from a circle, appropriately named the "Sacred Circle." Within this circle, the founders built a wooden Tabernacle, 48  $\times$  70 feet, surrounded by wooden benches for two-week meetings held during July and August. Some 250 tents were erected along the avenues leading to the circle during that first summer. The founders expected this tent village to last but a few weeks each summer, but the Grove proved to be such a salubrious environment compared to Washington's summer humidity, that many of the faithful came early or lingered long after the preaching ended. Wooden tents soon replaced the leaky canvas ones, many of them 14.5 feet wide by 24 feet long. A beam across the center held a curtain which divided the interior. A small porch was built on the front and a small tent attached to the rear. A number of the smaller houses in the Town today have evolved from this quaint beginning. Older residents refer to this design as "Early Methodist Architecture". a prominent feature of which is a sharply peaked roof pointed toward Heaven.

Early cottages had no street numbers but were identified by the names of their owners or by such pious designations as Faith, Hope, Charity, Service, and Equity. Others were called Peaceful Valley, Sunset, and Bide-a-wee. A few are still identified by such distinctive names as Little Acorns and Mulberry Cottage.

The transformation from a temporary tent village to one of wooden cottages was stimulated by the B & O, which shipped building materials free of charge in those early days. The railroad built a depot at Washington Grove and advertised "twenty trains per day at all hours of the day and night". The permanent cottage community then took shape along a more conventional grid of roads between the Circle and the railroad station, but with this unique feature: cottages were built facing pedestrian avenues which were off-limits to wagons and horses. Carriages were restricted to roads that ran behind the houses. The avenue walkways were covered

SEE CONTINUATION SHEET #2.

#### UNITED STATES DEPARTMENT OF THE INTERIOR **NATIONAL PARK SERVICE**

#### NATIONAL REGISTER OF HISTORIC PLACES **INVENTORY -- NOMINATION FORM**

DA	NPS	USE	ONLY				,	
<b>.</b>		£ 2.				,		
EC	EIVE	D	1					
			2.3	, <b>,</b> ,			et.	*
AT	EEN	TERE	D 🥍		F.H.			

Washington Grove Montgomery County
ITEM NUMBER

CONTINUATION SHEET Mary Tand

PAGE 2

(DESCRIPTION, continued)

with bluestone gravel to prevent muddy conditions. They were not paved with cement because the founders thought the cement would hold more of the summer heat than gravel. The wagon roads were dirt, but later were covered with cinders and, finally, with asphalt.

The original reason for the walkways is said to have been the safety of women and children. The typical Grove cottage or wooden tent facing these avenues had a porch, from which the residents greeted their strolling neighbors and enjoyed the cool evening air. A dozen walkways remain today as the founders intended: safe, traffic-free avenues covered with gravel, dedicated to strolling, jogging, children's games, and bicycle riding. Three of them are principal avenues through the length of the Town. Grove Avenue extends from the railroad, where two commuter trains a day stop, and passes in front of McCathran Hall, the Town's main meeting building, and the Woman's Club, the Town's two community buildings. This avenue once passed in front of the Albany Hotel, which occupied the site of the Woman's Club until it was razed in 1927. Three avenues connect Grove Avenue with the Sacred Circle. Although the Tabernacle is gone, the Circle remains, landscaped with shrubs and floral plants, accessible only by walkways and faced by vintage Grove cottages.

During the last half century the Town gradually became a year-round community. The Washington Grove Camp Meeting Association was dissolved in 1937, the year the Town was incorporated. The government of the Town has since been vested in a Town Meeting. Legislative and administrative authority is exercised by a six-member elected Council and an elected Mayor. Even with such secularization, however, the Town has managed to preserve its unique character while adapting to the needs of contemporary life.

With most of the houses still facing the gravel walkways and retaining the earlier architectural styles (discussed more fully in the next section), the relaxed ambience of the early summer cottage community situated under the Town's great oaks is still present.

#### ARCHITECTURAL DESCRIPTION

The architectural heritage of Washington Grove is one of adaptive reuse coupled with an eclectic spirit. This is not to say that the Grove residents have been mindless followers of any one architectural style; rather it is to admit that the needs of one generation will modify the constructs of the preceding generations. This is most notable in the architectural elements which so impressively create a "style" for the Grove.

SEE CONTINUATION SHEET #3.

#### UNITED STATES DEPARTMENT OF THE INTERIOR **NATIONAL PARK SERVICE**

#### NATIONAL REGISTER OF HISTORIC PLACES **INVENTORY -- NOMINATION FORM**

OR NES	USE ONL	-23. X		
	ELF.			
HE CEIVE	D 🗼 🦠		. a	
BATER	TERED			

Washington Grove Montgomery County CONTINUATION SHEET Maryland

**ITEM NUMBER** 

PAGE

(DESCRIPTION, continued)

The most pervasive, and hence most notable elements of the Town's architectural heritage are the following:

The high-pitched, steep gable ends, with their attendant high, narrow interior spaces.

The Gothic Revival detailing of the massing in all subsequent additions.

The use of windows not only to light the interior, but to create a special kind of light by using stained glass.

The porch as a unifying element to the additive parts of the house and as a stylistic "reminder" of the architecture of the South.

The dormer window in the high-pitched roof which allows the high interior space to become a renovated "second" floor.

The use of "gingerbread", taken from the Victorian style, to hark back to the

stylistic antecedents: the canvas-tent-become-house.

The integration of the houses into the trees, both in a spiritual context and in the actual blending of the form into the vertical trees.

The stylistic variety of Gothic Revival and Dutch Cottage as seen in all of the above.

Each of these elements make the Grove unique. They are further explained in the examples which follow.

- 1. The high-pitched roof has as its most direct antecedent in the Grove the tents used by the early Methodists for their summer retreats. As previously described, the desire to make these simple tents permanent led the users of the Grove to build more sturdy and form-evocative structures. Perhaps they knew these forms were also evident in the Gothic Revival of the late nineteenth century. The spirituality of the age inspired man to create in his built environment the same elements of nature which he enjoyed and openly sought. The first houses were of wood, since that material was plentiful and inexpensive, though it was probably also that only with wood could this style be realized.
- 2. The massing of the forms which contributes to the unique characteristic of Grove architecture also found its inspiration in the Gothic Revival. It may well be that the Gothic Cathedral, with its main nave and side aisles, suggested the use of the high-pitched roof with its lower additions off to the sides. With the addition of the porches on the front and sides, particularly when these porches have classical columns supporting the roof, this stylistic antecedent is a legitimate one. With the subsequent filling in of the porches to create bedrooms or kitchens, this direct visual link was broken, but the basic form is still evident today, allowing us to reconstruct the process.

SEE CONTINUATION SHEET #4.

### UNITED STATES DEPARTMENT OF THE INTERIOR NATIONAL PARK SERVICE

# ON MACHINED

### NATIONAL REGISTER OF HISTORIC PLACES INVENTORY -- NOMINATION FORM

Washington Grove
Montgomery County
CONTINUATION SHEET Maryland ITEM NUMBER 7 PAGE 4

#### (DESCRIPTION, continued)

- 3. Light, which was introduced into the houses for obvious reasons, also has a Gothic Revival precedent. There is the possibility of understanding the use of light on a spiritual level, one which the Gothic architect knew full well, and which this special location among the trees would also evoke. The high windows in the ends of the gables, both rectangular and the more evocative Gothic rose windows, were meant not only to introduce light into the long narrow spaces, but also to lighten the gable end, thus allowing those inside to view the trees and the constantly changing light as the sun moved through them.
- 4. The inclusion of a porch, sometimes only on the front of the house, but most often around three sides, is reminiscent of the side aisles of the Gothic Cathedral. But one must not discount the early Dutch Cottage influence which was so strong in the middle Atlantic states. This porch motif, so sensible in the warmer climate of the south, is even more sensible in the Grove, since the use of these porches was and is so much a part of the total social fabric of the Town. The residents use their porches in much the same way city-dwellers use sidewalk cafes—to sit and watch the world go by. The Town's layout of streets and paths was a direct result of the founding fathers' appreciation of people's desire to walk and visit and in that process to be in touch with their neighbors. The porches also had a minor interesting sub-category of architectural orders, some having but the plain square column with plinth, and others the round, hefty column with both plinth and capital. Here again the strong evocation of the Gothic had its place within an eclectic integrated assemblage.
- 5. The dormer, a feature of many architectural styles from Dutch to German to English, is also a strong feature of Grove houses. These dormers take mostly the same shape as the gable roof of the "core" house, but often there are variations, such as the "eyelid" dormer found on some of the Dutch inspired houses. The other very dominant style is the shed dormer, which is generally easier and cheaper to to build, and for that reason was generally more popular. It should be remembered these dormers often serve the purpose of bringing light and ventilation into the upstairs rooms created by flooring over the high living spaces below. Again, this was an economical and practical means of gaining additional living space, though at the expense of that grand two-story living area.

#### UNITED STATES DEPARTMENT OF THE INTERIOR **NATIONAL PARK SERVICE**

#### NATIONAL REGISTER OF HISTORIC PLACES INVENTORY -- NOMINATION FORM

MAR CORN		
aw in a	AR UTILL	÷ .
		4.5
<b>ECEIVED</b>		-
		4.
WIE FAI		

Washington Grove Montgomery County ITEM NUMBER

**PAGE** 

CONTINUATION SHEET Mary Tand

(DESCRIPTION, continued)

- 6. The use of "gingerbread" is perhaps the most interesting aspect of Grove houses. Its use is one of the factors that give the houses a unifying character. No two gable decorations are the same, but the similarities are strong. Some of the eaves are plain, but most have ornate barge boards with the peak of the gable finished with a post which sometimes has finial or pendant or both. When present, these posts are of the same decorative motif as the rakes; that is, when the rake is scrolled, the post is also carved. Taken from the Victorian style of carving the woodwork of porches, dormers, and other elements of the facade, this scroll work is in keeping with the early residents' desire to upgrade their cottages.
- 7. Finally, there is that non-tangible element which makes the Grove houses so unique, the integration of the houses into the forest. This "Town within a forest" is also a town of the forest, for the height of the houses, their narrow peaked roofs reaching for the sky, and the fact that the majority are of wood, make them blend into their surroundings so well it is often difficult to know precisely what the extent of the house really is. The landscaped lots meld with the natural surroundings, and the boundaries are often indistinguishable. It is this aspect, perhaps even more than the charm of the houses, which distinguishes the Grove and makes it an "oasis of tranquility and a rustic jewel", a place in the truest sense of the word.

#### INDIVIDUAL DESCRIPTIONS:

#### #1 The Circle (Photo #1)

The present owner, William K. Teepe, was born in 1906 in this house where his parents and his maternal grandparents lived. The grandfather of the owner had purchased and remodeled the original in the 1890s. He replaced the two small porches (one that faced the Circle and another on the west side of the house) with the present porch which covers the entire north end and west side. No major additions have been made to this structure, leaving it an example of how many of the houses in Washington Grove began.

The house is presently heated by two vintage oil burning stoves; the metal roof has been there for as long as the owner can remember. The exterior appears today very much as it has for more than eighty years: A narrow, 12-story frame structure with a narrow one-story addition on the rear, the house has double doors flanked by two windows in the gable end facing the Circle. It has shed-roofed dormers and bargeboard with post and pendant.

This property was enlarged in the 1930s when the owner purchased the lot between this and Locust Lane on which another cottage stood.

SEE CONTINUATION SHEET #6.

Form No. 10-300a (Hev. 10-74)

UNITED STATES DEPARTMENT OF THE INTERIOR NATIONAL PARK SERVICE

## NATIONAL REGISTER OF HISTORIC PLACES INVENTORY -- NOMINATION FORM

IN MAS LINE ORLY
· · · · · · · · · · · · · · · · · · ·
<b>《一种主意教育》《《新闻记》等《《《公》</b> 中的《《新教》的"诗······"(《《》)。
The state of the s
THE PARTY OF THE P
ATE EN IEREO

Was Moi CONTINUATION SHEET Maj	shington Grove ntgomery Count ryland	Y ITEM NUMBER	7	PAGE	6
--------------------------------------	--	------------------	---	------	---

(DESCRIPTION, continued)

### #2 416 Fifth Avenue (Photo #2)

A typical example of the Washington Grove "tent" house which has later taken on more additions, this structure exhibits many of the architectural elements which make Grove houses unique.

The "core" house, built in 1898, has the high peaked roof reminiscent of the tents which formed the town in its early days. The roof, now clad in asphalt shingles, was once covered with wooden split shakes, as still evident on the gable ends of the roof. The ceiling of the original part is the underside of the roof, opening the interior to the high, narrow, tent-like space. Several small skylights have been added on the roof slopes, increasing the open feeling of the space.

The "core" house, now the living room of the expanded house, has a stained-glass window in the gable over the front door. This glass is a further example of the integration of Victorian elements into the otherwise Gothic Revival motif of the high peak. Another window, facing onto Wade Park, is a heavy beveled glass prism.

The three-sided porch on the 1898 portion is in the Dutch revival tradition.

### #3 Locust Lodge - 313 Grove Avenue (Photo #3)

This house has been on the tax rolls for nearly 100 years, but until 1966 when the present owner purchased it, it was not used for year around living. There were no inside walls (except in one room), no central heating, and the earliest type of exposed electrical wiring was still in place. A screened porch extended the entire length of one end and one side of the cottage, and although the second story had flooring installed, it was otherwise unfinished.

The first remodeling, in 1966, added a first floor bedroom, relocated the stairway and substituted a fireplace for four doors that opened onto the porch. The second story was finished and a second bathroom added. In 1968 the next modernization provided a dining room and a two-car garage. The most recent addition, in 1976, widened the living room and gave place for a den that occupies what had formed a cul-de-sac between the garage and the original structure.


The lines of the original cottage are obvious within the additions that blend into it. The location of the property is unusual since it occupies two lots (and portions of two others), but only one boundary line is common to another private property. The other boundaries face Town park lands, and the rear of the house overlooks the upper end of Locust Lane.

SEE CONTINUATION SHEET #7.

Form No 10-300a (Hev 10-74)

UNITED STATES DEPARTMENT OF THE INTERIOR NATIONAL PARK SERVICE

#### NATIONAL REGISTER OF HISTORIC PLACES **INVENTORY -- NOMINATION FORM**



Washington Grove Montgomery County CONTINUATION SHEET Maryland

. ITEM NUMBER 7

PAGE 7

(DESCRIPTION, continued)

#### #4 McCathran Hall - Grove Avenue and Center Street (Photo #4)

The Assembly Hall was constructed in 1902 and dedicated on the 4th of July of that year. It was built to replace the Tabernacle, which had stood on the Sacred Circle. It was made octagonal in shape to closely approximate the communal nature of the Sacred Circle. Religious services were held in this building until 1955, when the Washington Grove Methodist Church was built diagonally behind it on Chestnut Road.

The building is covered with cedar shingles and has large windows on all sides. The rafters are said to have been exposed originally; a roof was added when the hall began to be used year around.

This building, also known as the Town Hall, was renamed McCathran Hall in 1957. At that time it was dedicated to Irving L. McCathran, who was retiring after twenty years as the Mayor of Washington Grove.

#### #5 213 Grove Avenue (Photo #5)

The original cottage, which consisted of the front dormered section and the open three-sided porch, is believed to have been constructed in the late 1870s. The dates of the several additions are not precisely determined. In the 1940s, a bay window was added although the house already stood on the lot line; the bay window is on the lot of the cottage next door. Also at this time, the second story of the living room was closed off to make a bedroom and bath. The present owners enclosed the last bedroom, which was a porch, and added a bath and utility area at the rear. The old portion of the house still rests on the original cedar post foundations.

The kitchen and utility areas are located near the rear of the house for convenient service access from the street. The living room is located in the front of the house for gracious company access from the Avenue. The house and yard occupy two of the original lots, and the slightly sunken patio with its sun dial and flower bed are built in the foundation of the cottage next door.

#### #6 112 Grove Avenue (Photo #6)


Although the actual date of construction has been lost, this cottage is considered typical Grove house, especially as it has undergone little exterior change. is the second oldest house built as a house, since the houses on the Circle began as tents and were then enlarged or moved to other locations.

The mother of the current owner, Zoe Wadsworth, bought the house in 1923,

SEE CONTINUATION SHEET #8.

### UNITED STATES DEPARTMENT OF THE INTERIOR NATIONAL PARK SERVICE

#### NATIONAL REGISTER OF HISTORIC PLACES INVENTORY -- NOMINATION FORM



Washington Grove Montgomery County

CONTINUATION SHEET Mary land

. ITEM NUMBER

7 PAGE

8

(DESCRIPTION, continued)

beginning the process so many of the older Grove homes have gone through: winterization, plumbing, heating, and enclosing porches for bedrooms and additional living space. In the case of Zo-Mar (the cottage name), the exterior has changed very little since 1918. See floor plan.

#### #7 108 Grove Avenue (Photo #7)

This house was constructed in 1908 by a subcontractor for Union Station and was designed by the architect of the Capitol. It reflects the influence of the railroad of that period, being of a design similar to many railroad stations. Bluestone railroad ballast was used instead of conventional gravel in the form-poured concrete foundation posts. The room currently used for utilities is a 14' x 16' room with concrete floors, ceilings and walk, the latter measuring almost a foot thick. This room is sunk well below ground level and hooks for meat hanging are still in the ceiling rafters.

The house is supported by 10' tapering concrete posts, 7" x 7" at the top and 11" x 11" at the base. These are unusual because most foundations of older homes in the Town are old trees or cedar posts. The house was built with a double fireplace, one side facing the living room and the other, the dining room. This is also supported by concrete pillars at each corner. The interior was constructed with Georgia bell pine, a very splintery wood, with light partitions separating the rooms. The house is original as it stands, with some interior modifications such as full paneling of the walls (on both sides of the studs) and the addition of two bathrooms. However, the house was constructed with full indoor plumbing.

#### #8 119 Maple Avenue (Photo #8)

The original house was built circa 1885. It was moved from Sixth Avenue, near the Circle, to its present location in 1904. This was accomplished in one day with logs and horses. This cottage, along with many others in the Grove, was designed (and sometimes built) by its first owner. Its present site is one of the largest in the Town, consisting of almost an acre.

The original house consisted of a front or living room, a small room on the second story above it, and two rooms and a pantry behind it. Soon after the house was moved a 1½-story addition was built to the right of the living room, and a wrap-around porch was added to the front of the house. The house is sheathed with cedar shingles. The roof over the living room and the two-story addition is covered with unpainted asphalt shingles. Most of the interior walls are plastered with unpainted wainscoting. The remaining walls are paneled and stained to match the wainscoting. This was a summer house until 1955 when it was converted to a year around residence.

1500-1599 1600-1699 1700-1799 X1800-1899 _X1900-	—ARCHEOLOGY-HISTORIC  —AGRICULTURE  —ART  —COMMERCE  —COMMUNICATIONS	—CONSERVATION —ECONOMICS —EDUCATION —ENGINEERING —EXPLORATION/SETTLEMENT —INDUSTRY —INVENTION	X_LANDSCAPE ARCHITECTURE LAW LITERATURE MILITARY MUSIC PHILOSOPHY  X_POLITICS/GOVERNMENT	X_RELIGION SCIENCESCULPTURESOCIAL/HUMANITARIANTHEATERTRANSPORTATIONOTHER (SPECIFY)
SPECIFIC DATE	s 1873 to present	BUILDER/ARCH		

Washington Grove is an incomparable town--unique in its roots, in its initial land use plan, in the design of its dwellings, in its determination to retain more land in a natural state as forests and parks than developed property, and in the character of its history by preserving this uniqueness.

Historically, Washington Grove is in that special class of nineteenth century American religious settlements which trace their origins to the American passion for freedom of religious expression. Its founders were the clergy of the principal Methodist congregations of Washington, D.C. and the presiding elder of the Washington district of a century ago. They realized their dream of a summer camp meeting ground by founding Washington Grove. Their idea was so successful that Sunday meetings were said to have drawn as many as 10,000 worshippers. Excursion trains from Washington brought the faithful with their picnic baskets, Bibles, hymnals, and children. Services, announced by the bell which today hangs at McCathran Hall, were held day and night.

Joal oil lamps and, later, gasoline torches were used to light up the Sacred Circle and its Tabernacle. Nearly 500 people are said to have come forward to accept Christ in those first few years.

The by-laws adopted by the Washington Grove Camp Meeting Association in 1878 set the tone of the early community which evolved around the camp meetings. They included strict "blue laws" against "Sabbath-breaking": no "bodily labor on the Lord's Day", nor "gambling, fishing, fowling, hunting, or unlawful pastime or recreation". However, before he became President of the United States, Senator Warren Harding was a frequent visitor in the Grove home of Carl Loeffler, a Republican Party official whose poker parties may have violated the spirit of the founding fathers but appealed to the senator

The by-laws also prohibited traffice in "spiritous or fermented liquor" within two miles of the meeting or "blowing horns, firing guns, disorderly conversations or any other means with intent to disrupt worship". Temperance Day was observed at each camp meeting by speakers from the Anti-Saloon League and the Women's Christian Temperance Union. Methodist asceticism prevailed for decades. The minutes of the 1894 meeting of the Association note a request from the young ladies that dancing in the park be permitted. It was denied. Tennis and other sports were also banned on Sundays.

Form No 10-300a (Hev 10-74)

UNITED STATES DEPARTMENT OF THE INTERIOR NATIONAL PARK SERVICE

#### NATIONAL REGISTER OF HISTORIC PLACES INVENTORY -- NOMINATION FORM



Washington Grove Montgomery County CONTINUATION SHEET Mary and

PAGE

8

(SIGNIFICANCE, continued)

Today, the popularity of Sunday tennis symbolizes the cultural transformation of the community. This change began in 1902 with the construction of an assembly hall by the newly organized Grove Chautauqua Assembly. Christian culture and wholesome entertainment were the stated objectives for what had become a summer community of affluent Methodists who lived in Washington but built summer cottages in the Grove. Lectures proved popular on such topics as "The Ideal Woman", "The Reveries of a Bachlor", "What is Love?", and "How to Manage a Husband". Stereopticon picture shows, minstrel shows, self-improvement instruction, recitations from Shakespeare, dog acts, and other forms of secular entertainment constituted a steady erosion of the original spiritual purpose of Washington Grove. This change represented the popular choice of the Methodist community which settled here--so popular that an auditorium seating 1,400 was built in 1905 and used until it was razed in 1963.

What has been preserved through more than a century of changing values is the basic physical integrity of the community: its layout, its houses facing pedestrian walkways, its parks interspersed among cottage clusters, and its forest preserves.\*(See Item 7 for elaboration of architectural significance.) This has been achieved by Grove citizens through volunteer work under the leadership of an elected mayor and council, and through that vehicle of direct democracy, the annual Town Meeting. means of Town ordinances, a forest preservation policy adopted in 1972, a Master Plan adopted in 1975, and the enforcement procedures of the Town's Planning Commission and the Council, Washington Grove has prevented any of its lands from being industrialized and all but a tiny fraction of one corner from being commercialized. Efforts to preserve its residential character as a community of single-family homes have so far been successful.

Development of property surrounding the Town has created anxiety within the community about its capacity to preserve its natural assets and historical integrity against mounting external pressures. An apartment housing development along the eastern edge of Lake Woods, for example, has resulted in heavy storm water drainage into the woods which threatens the root system of mature trees in that area. The Town has begun fencing the perimeter of its woods to prevent random tree cutting and trashing. Booming population in this area of Montgomery County during the 1970s, overtaxing road systems, compelled the Town to restrict traffic during rush hours and to discourage all through traffic by erecting stop signs at each intersection. County and state road-widening projects, including the proposed Outer Beltway and the nearby Shady Grove Metro Station, threaten the Town's basic preservation policy, if not the ultimate destruction of its historical cottage community character, and its transformation into another rootless suburban settlement with no sense of uniqueness and no discernible trace of its rich and still evident historical origins.

### UNITED STATES DEPARTMENT OF THE INTERIOR NATIONAL PARK SERVICE

### NATIONAL REGISTER OF HISTORIC PLACES INVENTORY -- NOMINATION FORM

OR NPS I	SE ONLY			111 212
			<b>1.6</b> 80 m.	
FORMED		SY X 12		
FCELAED	12 W	<		4.4
	i en ici vis	7 c.s		
ATE ENT	EDEN -			

Washington Grove Montgomery County

CONTINUATION SHEET Mary and

ITEM NUMBER

PAGE 9

(SIGNIFICANCE, continued)

Today, Washington Grove remains a small town with a genuine community spirit and a strong sense of purpose in preserving those aspects of the original design which its contemporary residents cherish for the high quality of life they afford. However, during its second century, especially in the years immediately ahead, Washington Grove will face its most difficult challenges. Recognition of its historical value can help it to survive changes which threaten to obliterate the evidence of its past in the name of progress for the future.

### MAJOR BIBLIOGRAPHICAL REFERENCES

M:21-5

Shantz, Rosalie Hardy, Grove Gatherings, Published by the Woman's Club of Washington Grove, 1975.

	<u> </u>		
10 GEOGRAPHICAL DA	\TA		
ACREAGE OF NOMINATED PROPERTY		<u> </u>	
QUADRANGLE NAME		QUADRANC	TIE COALE
UTM REFERENCES		QUADRANC	SLE SCALE
ZONE EASTING	NO DE TUNIO	B	_
	NORTHING	ZONE EASTING	NORTHING
ELJ []		FLJ LJJJ	لبليليا
ا اللالالا		HL_1	11.1.1.1
VERBAL BOUNDARY DESCRIPT	ION		
·		N.	
LIST ALL STATES AND CO	UNTIES FOR PROPERTI	ES OVERLAPPING STATE OR CO	
	OWNED TOWN HOT ENTI	ES OVERLAPPING STATE OR CO	JUNIT BOUNDARIES
STATE	CODE	COUNTY	CODE
STATE ;	CODE	COUNTY	CODE
7.00.			
I FORM PREPARED BY			
NAME/TITLE John H. Pentecos	st, Chairman, ass	sisted by Andras Nagy	ATA and
ritolius ricca cili al	n (photography)		A.I.A., and
ORGANIZATION		DAT	E
Town of Washington Grove	e Planning Commis		1978
107 Grove Avenue			PHONE
CITY OR TOWN		H:(301) 869-6	810/ 0:(301) 447-2578
Washington Grove		Maryl	
STATE HISTORIC PR	ESERVATION	OFFICED CEDTIFIC	CATION
		HIS PROPERTY WITHIN THE STA	ATE IS:
NATIONAL	STATE	LOCA	
As the designated State Historic Prese	rvation Officer for the Na	tional Historic Preservation Act of	1966 /Public Law PD 6651 1
nereby nominate this property for incl	usion in the National Re	gister and certify that it has been	evaluated according to the
criteria and procedures set forth by the	National Park Service.		
STATE HISTORIC PRESERVATION OFFICE	R SIGNATURE	•	
TITLE			
STATE HISTORIC PR	RESERVATION OFFIC	<u>FR</u> DAT	E
R NPS USE ONLY			
I HEREBY CERTIFY THAT THIS PRO	Prent is included if	THE NATIONAL REGISTER DAT	
KEEPER OF THE NATIONAL REITEST:	GISTER		
CHIEF OF REGISTRATION		DAT	
			GPO 921-803

#### MARYLAND HISTORICAL TRUST WORKSHEET

#### NOMINATION FORM for the NATIONAL REGISTER OF HISTORIC PLACES, NATIONAL PARKS SERVICE

NAME COMMON:					
	/ <u>/</u>	- i			
Washington (	rove/Uaki	mont		<del></del>	
	Carrer Cor	C			
Washington	GLOVE Can	mp Grounds			
LOCATION		•	20 (3) (3) (4) (4) (4) (4) (4) (4) (4) (4) (4) (4		
STREET AND NUMBER:			•		
Laytonsvill	.e Road (F	Rte. 124)			
Washington	Grove				
		a a sa	UNTY:		
<u>Maryland</u>		1 1	Montgo	mery	
CLASSIFICATION		**************************************			
CATEGORY (Check One)		OWNERSHIP		STATUS	ACCESSIBL TO THE PUBL
	Public	0.11-4		1	-
	Privete	Public Acquisition:		Occupied?	Yes:
	Both	Being Con		Unoccupied	953 Hannahilan
Object	LI DOM	C Salud Coll	1)03reu	Preservation wor	k No
				in progress	140
PRESENT USE (Check One or A	fore as Appropriat	(e)			
☐ Educational ☐ Mi	dustrial ilitary useum	Private Residence Religious Scientific		Other (Specity)	
☐ Educational ☐ Mi	ilitary	Religious		Other (Specify)	
☐ Educational ☐ Mi ☐ Entertainment ☐ Mo  ☐ WNER OF PROPERTY  OWNER'S NAME:	ilitary	Religious Scientific		Other (Specify)	
☐ Educational ☐ Mi ☐ Entertainment ☐ Mo  ☐ WNER OF PROPERTY	ilitary	Religious Scientific		Other (Specify)	
Educational Mi Entertainment Mo WNER OF PROPERTY OWNER'S NAME: Various Pri STREET AND NUMBER:	ilitary	Religious Scientific	-	Other (Specify)	
☐ Educational ☐ Mi ☐ Entertainment ☐ Mo  ☐ WNER OF PROPERTY  ☐ OWNER'S NAME:  Various Pri	ilitary	Religious Scientific	STATE:	Other (Specify)	
Educational Mi Entertainment Mi OWNER OF PROPERTY OWNER'S NAME: Various Pri STREET AND NUMBER: City or town:	oseum vate Owne	Religious Scientific		Other (Specify)	
Educational Mi Entertainment Mi OWNER OF PROPERTY OWNER'S NAME: Various Pri STREET AND NUMBER: CITY OR TOWN:	useum  vate Owne	Religious Scientific		Other (Specify)	
Educational Mi Entertainment Mi WNER OF PROPERTY OWNER'S NAME:  Various Pri STREET AND NUMBER:  City or town:  OCATION OF LEGAL DESC	Vate Owner	Religious Scientific		Other (Specify)	
Educational Mi Entertainment Mi OWNER OF PROPERTY OWNER'S NAME: Various Pri STREET AND NUMBER: CITY OR TOWN: CCATION OF LEGAL DESC COURTHOUSE, REGISTRY OF E	Vate Owner	Religious Scientific		Other (Specify)	
Educational Mi Entertainment Mi WNER OF PROPERTY OWNER'S NAME:  Various Pri STREET AND NUMBER:  City or town:  OCATION OF LEGAL DESC	Vate Owner	Religious Scientific		Other (Specify)	
Educational Mi Entertainment Mi OWNER OF PROPERTY OWNER'S NAME: Various Pri STREET AND NUMBER:  CITY OR TOWN: OCATION OF LEGAL DESC COURTHOUSE, REGISTRY OF E MONTGOMERY STREET AND NUMBER:	Vate Owner	Religious Scientific		Other (Specify)	
Educational Mi Entertainment Mi OWNER OF PROPERTY OWNER'S NAME: Various Pri STREET AND NUMBER:  CITY OR TOWN: OCATION OF LEGAL DESC COURTHOUSE, REGISTRY OF E MONTGOMERY STREET AND NUMBER:  CITY OR TOWN:	Vate Owner	Religious Scientific	STATE:		
Educational Mi Entertainment Mi WHER OF PROPERTY OWNER'S NAME: Various Pri STREET AND NUMBER: CITY OR TOWN: COATION OF LEGAL DESC COURTHOUSE, REGISTRY OF E MONTGOMERY STREET AND NUMBER: CITY OR TOWN: ROCKVILLE	Vate Owner of the County County County Co	Religious Scientific ers ourthouse	STATE: STATE Ma	ryland	
Educational Mi Entertainment Mi WHER OF PROPERTY OWNER'S NAME: Various Pri STREET AND NUMBER: CITY OR TOWN: COATION OF LEGAL DESC COURTHOUSE, REGISTRY OF E MONTGOMERY STREET AND NUMBER: CITY OR TOWN: ROCKVILLE Title Reference C	vate Owne	Religious Scientific ers ourthouse	STATE: STATE Ma	ryland	
Educational Mi Entertainment Mi WNER OF PROPERTY OWNER'S NAME:  Various Pri STREET AND NUMBER:  CITY OR TOWN:  MONTGOMERY STREET AND NUMBER:  CITY OR TOWN:  ROCKVILLE  CITY O	vate Owne	Religious Scientific ers ourthouse	STATE: STATE Ma	ryland	
Educational Mi Entertainment Mi WHER OF PROPERTY OWNER'S NAME: Various Pri STREET AND NUMBER: CITY OR TOWN: COATION OF LEGAL DESC COURTHOUSE, REGISTRY OF E MONTGOMERY STREET AND NUMBER: CITY OR TOWN: ROCKVILLE Title Reference C	vate Owne	Religious Scientific ers ourthouse	STATE: STATE Ma	ryland	
Educational Mi Entertainment Mi WNER OF PROPERTY OWNER'S NAME:  Various Pri STREET AND NUMBER:  CITY OR TOWN:  MONTGOMERY STREET AND NUMBER:  CITY OR TOWN:  ROCKVILLE  CITY O	vate Owner of Current	Religious Scientific ers ourthouse	STATE: STATE Ma	ryland	
Educational Mi Entertainment Mi WNER OF PROPERTY OWNER'S NAME: Various Pri STREET AND NUMBER:  CITY OR TOWN: OCATION OF LEGAL DESC COURTHOUSE, REGISTRY OF E MONTGOMERY STREET AND NUMBER:  CITY OR TOWN: ROCKVILLE TITLE REFERENCE OF EPRESENTATION (N EXIST TITLE OF SURVEY: NONE	vate Owner  RIPTION DEEDS, ETC: County Co	Religious Scientific ers  ourthouse t Deed (Book	STATE: STATE Ma	ryland	7 Local
Educational Mi Entertainment Mi WNER OF PROPERTY OWNER'S NAME: Various Pri STREET AND NUMBER:  CITY OR TOWN: OCATION OF LEGAL DESC COURTHOUSE, REGISTRY OF E MONTGOMERY STREET AND NUMBER:  CITY OR TOWN: ROCKVILLE TITLE REFERENCE OF EPRESENTATION IN EXIST	vate Owner  RIPTION DEEDS, ETC: County Co	Religious Scientific ers  ourthouse t Deed (Book	STATE: STATE Ma	ryland, #):	Local
Educational Mi Entertainment Mi WNER OF PROPERTY OWNER'S NAME: Various Pri STREET AND NUMBER:  CITY OR TOWN: OCATION OF LEGAL DESC COURTHOUSE, REGISTRY OF E MONTGOMERY STREET AND NUMBER:  CITY OR TOWN: ROCKVILLE TITLE REFERENCE OF EPRESENTATION (N EXIST TITLE OF SURVEY: NONE	vate Owner  RIPTION DEEDS, ETC: County Co	Religious Scientific ers  ourthouse t Deed (Book	STATE: STATE Ma	ryland, #):	] Local
Educational Mi Entertainment Mi WNER OF PROPERTY OWNER'S NAME: Various Pri STREET AND NUMBER:  CITY OR TOWN: OCATION OF LEGAL DESC COURTHOUSE, REGISTRY OF E MONTGOMERY STREET AND NUMBER:  CITY OR TOWN: ROCKVILLE TITLE REFERENCE OF EPRESENTATION (N EXIST TITLE OF SURVEY: NONE	vate Owner  RIPTION DEEDS, ETC: County Co	Religious Scientific ers  ourthouse t Deed (Book	STATE: STATE Ma	ryland, #):	] Local
Educational Mi Entertainment Mi WHER OF PROPERTY OWNER'S NAME: Various Pri STREET AND NUMBER: CITY OR TOWN: OCATION OF LEGAL DESC COURTHOUSE, REGISTRY OF E MONTGOMERY STREET AND NUMBER: CITY OR TOWN: ROCKVILLE TITLE REFERENCE ( REPRESENTATION IN EXIST TITLE OF SURVEY: NONE DATE OF SURVEY: DEPOSITORY FOR SURVEY RE	vate Owner  RIPTION DEEDS, ETC: County Co	Religious Scientific ers  ourthouse t Deed (Book	STATE: STATE Ma	ryland, #):	] Local
Educational Mi Entertainment Mi WHER OF PROPERTY OWNER'S NAME: Various Pri STREET AND NUMBER: CITY OR TOWN: OCATION OF LEGAL DESC COURTHOUSE, REGISTRY OF E MONTGOMERY STREET AND NUMBER: CITY OR TOWN: ROCKVILLE TITLE REFERENCE ( REPRESENTATION IN EXIST TITLE OF SURVEY: NONE DATE OF SURVEY: DEPOSITORY FOR SURVEY RE	vate Owner  RIPTION DEEDS, ETC: County Co	Religious Scientific ers  ourthouse t Deed (Book	STATE: STATE Ma	ryland, #):	] Local

02

7.	DESCRIPTION							
		(Chec	k One)					
	CONDITION	Excellent Good Fair Deteriorated Ruins Unexposed						
		(Check One)	(Check One)					
		Altered Uncitered	☐ Moved ☐ Original Site					
- 1	DESCRIBE THE RE	FEFNIT A ID ODICINAL (if known) DUVELED LANGE						

The camp centers on the Assembly Hall, an octagonal, shingled building with four large windows on each face.

The entrance is marked by a pedimented porch with large, double doors.

Several older houses survive. These generally have very steep gables with finials or stick-style trim. Shed-roofed gables light the second floor. Porches around the houses have bracketed posts. The sheathing is shingle or weatherboard.

Many houses were built after the camp was closed.

These are early twentieth century colonial revival buildings.

- :	ŧ	/	1	•
	2			
	(	-		)
	•			
	į		•	•
	(			
م	60	-		,
	ž		ť	
	ı	-		-
	•	,		1
	:	2	2	
	•			•
	ı	•		
	•			
	•			
	•	•		1

PERIOD	(Check One or More as Pre-Columbian 15th Century	Appropriate)  16th Century  17th Century	18th Century	20th Century
	IC DATE(S) (If Applica			
AREAS (	Aboriginal Prehistoric Historic Agriculture Architecture Aft Commerce Conservation	Education Education Engineering Industry Invention Landscape Architecture Military	Political Religion/Phi- losophy Science Sculpture Social/Human- itarian Theater	Urban Planning Other (Specify)
		Music	☐ Transportation	
STATEM	ENT OF SIGNIFICANC			

			*******				***********		
						•			
		•		•					
	*								
				,					
CENCE	RAPHICAL DATA		23 A.Y.			1.0200000000000000000000000000000000000		88384887733778	
	ATITUDE AND LONGIT	JDE COORDINATES	7	- L	TITUDE	AND LONG	SITUE	E COORDIN	ATES
	ING A RECTANGLE LOC		0		NING THE		POIN	T OF A PRO	
ORNER	LATITUDE	LONGITUDE	R	L	ATITUDE			LONGITU	JDE .
	Degrees Minutes Seconds	Degrees Minutes Seconds		Degrees	Minutes	Seconds	Degi	ees Minute	s Secon
NW	•	•		0		•		•	•
NE									
SE									
SW	MATE ACREAGE OF NO	MINATED PROPERTY:			<del></del>			<u> </u>	
		· · · · · · · · · · · · · · · · · · ·		<del></del>				<del></del>	
Acrea	age Justifica	tion:							
	•							•	
					*				
					•				
	PREPARED BY								
	ID TITLE:					•			
CHIL		, Park Histor	1.a	<u>n</u>	<del></del>	<del></del>	-15	ATE	
M-NC							- 1		<b>-7</b> /
	AND NUMBER:			·				2 Aug.	/4
	Georgia Aver	2110							
ITY OR		iue	s	TATE	+	<del></del>	<del></del>		
Silv	er Spring			Mary]	and				
		_					<u></u>		
Stat	<u>e Liaison Off</u>	icer Review:	(	Office	Use	Only)			· ·
٠.	ianifiana -	.e .hi	·4						•
5		of this proper							
	National [	State [ Local							
									•

